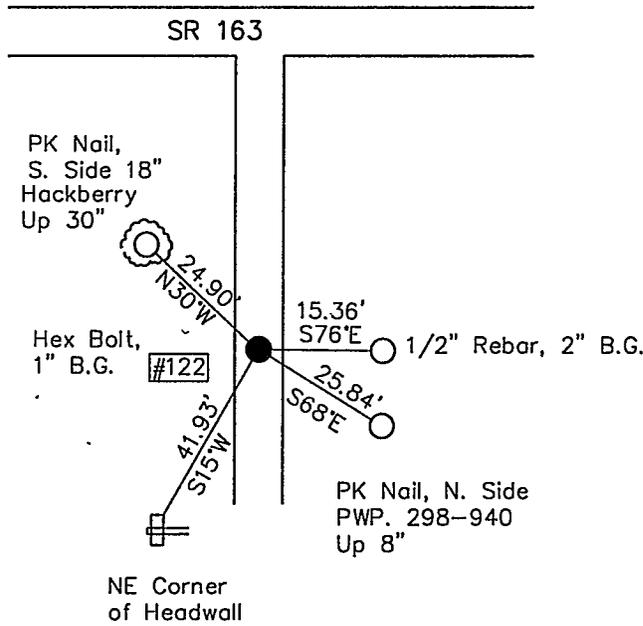
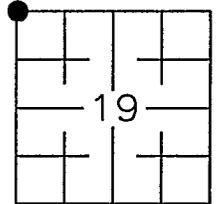
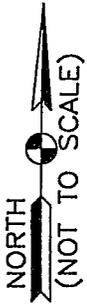


# VERMILLION COUNTY, IND. "MONUMENT RECORD" OF

LAND SURVEY MONUMENTS SITUATED IN SECTION 19, TOWNSHIP 14 NORTH,  
RANGE 9 WEST, OF THE 2 ND PRINCIPAL MERIDIAN, VERMILLION  
COUNTY, INDIANA

MONUMENT DESCRIPTION AND REMARKS: HEX BOLT 1" BELOW GRADE

RECOVERY TIE DRAWING



West Line  
Sec. 19, T14N, R10W/R9W

122 = Point No.

*Alvin L. Paul 3-4-97*



STATE OF \_\_\_\_\_  
COUNTY OF \_\_\_\_\_ SS

I, \_\_\_\_\_, HEREBY  
CERTIFY THAT THIS DOCUMENT WAS PREPARED  
UNDER MY DIRECTION IN ACCORDANCE WITH  
IND. CODE 36-2-12-11-(D)-(3) AND THE ABOVE  
DATA IS GIVEN UNDER MY HAND AND SEAL

THIS \_\_\_\_\_ DAY OF \_\_\_\_\_, 19 \_\_\_\_\_ A.D.

INDIANA REGISTERED LAND SURVEYOR NO. \_\_\_\_\_

OR \_\_\_\_\_  
UNITED STATES GOVERNMENT AGENCY

SPACE RESERVED FOR  
RECORDING OFFICER

*[Signature]*

DATE FILED \_\_\_\_\_

TITLE